



Hurricane Matthew Status of Operations

11:00 AM October 23, 2016

Statewide Summary – SCDOT is working to repair infrastructure damaged by Hurricane Matthew. In addition to infrastructure repair, SCDOT has implemented a significant effort to remove storm related debris.

Damage assessment teams continue to review infrastructure damage and prepare estimates and quantities necessary to perform repairs using in-house and contractor forces. SCDOT bridge inspectors are also working to assess support structures for damage, and other conditions such as scour.

The Socastee Bridge on the Intracoastal Waterway in Horry County has resumed normal operations and is now open to marine traffic.

Included below is summary information regarding closures and debris accomplishments. Detailed reports are also attached.

Road / Bridge Closures Due to Matthew - as of the time of this report. Include in this total are 8 closures on primary routes.

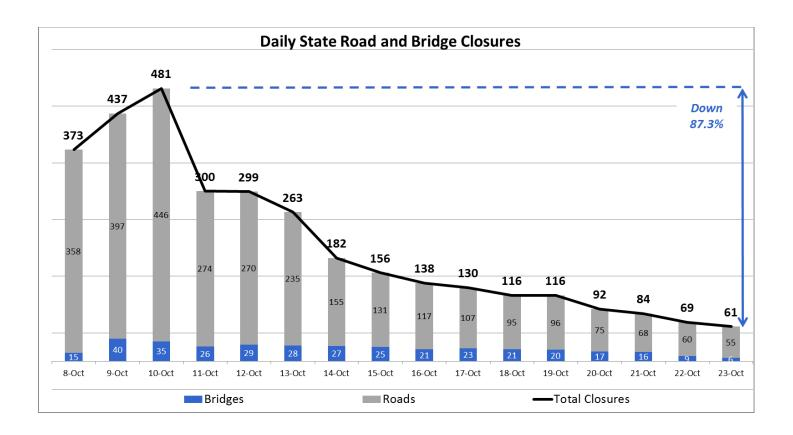
99,184 Cubic yards of storm related debris removed.







The chart below represents the number of road and bridge closures recorded each day.



SCDOT's Storm Resources are available at: http://www.scdot.org/getting/Matthewresources.aspx

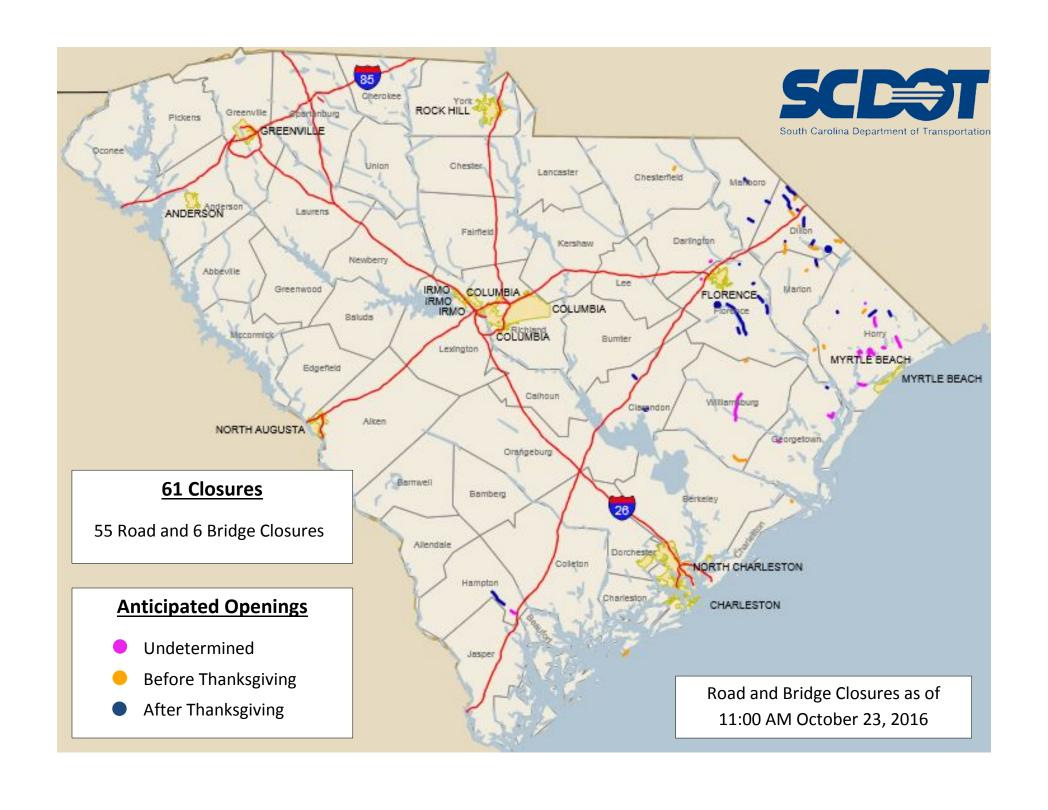
SC Hurricane Guide is available at:

http://www.scemd.org/planandprepare/preparedness/preparefor/26-guides-and-brochures/142-south-carolina-hurricane-guide









Charleston County

Road Name	Direction	From	То	Description	Anticipated Opening
South Santee Rd S- 857	вотн	US 17 Mile Point:03.80	Seven Mile Rd Mile Point:04.60	Closed due to road washout.	Before Thanksgiving
Chesterfield (County				
Road Name	Direction	From	То	Description	Anticipated Opening
<u>Songbird Road</u> (S-13-166) S- 166	вотн	Teals Mill Road (S-20-20) Mile Point:00.00	Bear Creek Road (S-13- 79) Mile Point:01.02	Closed due to road washout.	Before Thanksgiving
Clarendon Co	unty				
Road Name	Direction	From	То	Description	Anticipated Opening
<u>King Road</u> <u>S- 810</u>	вотн	SC 260 Mile Point:00.00	S-14-63 Mile Point:02.04	Closed due to road washout.	After Thanksgiving
Old Georgetown Road S- 23	ВОТН	S14-111 (Bradham Road) Mile Point:03.46	S14-126 (Crossroads Church Road) Mile Point:05.21	Closed due to road washout.	After Thanksgiving
Colleton County					
Road Name	Direction	From	То	Description	Anticipated Opening
Palmetto Blvd SC 174	вотн	Lybrand street Mile Point:02.11	Ends at the beach Mile Point:04.10	Road closed by Town Officials	Before Thanksgiving
Darlington County					
Road Name	Direction	From	То	Description	Anticipated Opening
Bethea Road S- 431	вотн	US-52 (S. Main Street) Mile Point:00.00	S-429 (Home Avenue) Mile Point:00.49	Closed due to dam failure.	Undetermined
Dillon County	•				
Road Name	Direction	From	То	Description	Anticipated Opening

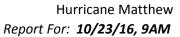
Ash Pole Swamp S- 744		Old Page (S-17- 745) Mile Point:00.43	Bearswamp (S-17-56) Mile	Closed due to road washout.	Before Thanksgiving
<u>Bakers Mill</u> <u>Road</u> <u>S- 70</u>	ВОТН	Oakland Road (S-17-61) Mile Point:00.00	Point:01.58 Highway 57 (SC 57) Mile Point:04.70	Closed due to road washout.	After Thanksgiving
<u>Deerwood</u> <u>Avenue</u> <u>S- 419</u>	BOTH	SC 9 Mile Point:00.00	Washington Street (S-17- 102) Mile Point:00.29	Closed due to road washout.	Before Thanksgiving
<u>Highway 501 S</u> <u>US 501</u>	ВОТН	US-301 (Highway 301 S) Mile Point:14.26	Marion County Mile Point:16.53	Closed due to road washout.	Before Thanksgiving
<u>Highway 9 W</u> <u>SC 9</u>	ВОТН	S-23 (Harllees Bridge Road) Mile Point:07.53	S-683 (Scottland Road) Mile Point:09.67	Closed due to road washout.	Before Thanksgiving
Judson Road S- 192	ВОТН	Harllees Bridge Road (S-17-23) Mile Point:00.00	Highway 57 (SC 57) Mile Point:04.92	Closed due to road washout.	After Thanksgiving
Mt. Calvary Road S- 44	ВОТН	SC 9 Mile Point:04.26	Country Club Road (S-17- 198) Mile Point:07.07	Closed due to road washout.	After Thanksgiving
N. Richardson Street US 301	NORTH	L-231 (W. Rice Street) Mile Point:04.19	L-129 (Zelle Street) Mile Point:04.27	Damage to brick arch culvert. One lane open in each direction.	After Thanksgiving
Oakland Road S- 61	ВОТН	Oscar Road (Local) Mile Point:05.60		Closed due to washout at bridge.	After Thanksgiving
Oakland Road S- 61	ВОТН	Saw Mill (S-17-62) Mile Point:00.69		Closed due to road washout.	Before Thanksgiving
Old River Road S- 42	ВОТН	Statepark Road (S-22) Mile Point:00.00	SC 41 Mile Point:02.95	Closed due to road washout.	Before Thanksgiving
Oven Bottom S- 75	ВОТН	East 7th Avenue (S-17-201) Mile Point:00.50	Fordtown (S-17-277) Mile Point:01.11	Closed due to road washout.	Before Thanksgiving
Rabbit Island Road S- 74	ВОТН	Mears Road (S-17-762) Mile Point:05.32	Mears Road (S-17-762) Mile Point:05.32	Closed due to road washout.	After Thanksgiving
State Park Road S- 22	ВОТН	Old River Road (S-17-42) Mile Point:01.16	Joann Branch Road (S-17- 155) Mile Point:03.88	Closed due to road washout.	After Thanksgiving

Road Name	Direction	From	То	Description	Anticipated Opening		
Byrnes Blvd. S- 1054	вотн	S-1247 Mile Point:00.72	S-1055 Mile Point:00.97	Closed due to road washout.	After Thanksgiving		
<u>Friendfield Road</u> <u>S- 34</u>	ВОТН	SC-327 Mile Point:00.00	S-1799 Mile Point:11.96	Closed due to road washout.	After Thanksgiving		
National Cemetary Road S- 13	ВОТН	Firetower Road Mile Point:16.67	Bethel Road Mile Point:17.75	Closed due to washout at bridge.	After Thanksgiving		
Old Georgetown Rd S- 461	ВОТН	Swamp Fox Rd Mile Point:07.06	Anderson Bridge Rd Mile Point:08.82	Partial or full collapse of bridge.	After Thanksgiving		
Old River Road S- 57	ВОТН	Delta Mills Rd Mile Point:16.96	Keefe Rd Mile Point:19.34	Closed due to road washout.	After Thanksgiving		
Old River Road S- 57	ВОТН	Seven Mile Road Mile Point:12.95	Basswood Road Mile	Closed due to road washout.	After Thanksgiving		
<u>Pelican Drive</u> <u>S- 1400</u>	вотн	Farmwood Dr Mile Point:00.79	Point:15.80 Lake Oakdal Dr Mile	Closed due to dam failure.	Undetermined		
Stagecoach Road S- 136	вотн	US-301 Mile Point:00.96	Point:00.93 S-100 Mile Point:00.96	Closed due to road washout.	After Thanksgiving		
Georgetown	Georgetown County						
Road Name	Direction	From	То	Description	Anticipated Opening		
Exodus Drive S- 264	вотн	Planrtersville Drive Mile Point:03.10	Bromell Drive Mile Point:04.74	Closed due to flooding.	Undetermined		
Gapway Road S- 20	ВОТН	Kent road Mile Point:08.82	Garrison Road Mile	Closed due to flooding.	Undetermined		
Old Pee Dee Road S- 36	вотн	Cohen Drive Mile Point:06.08	Point:09.90 Carvers Bay Road Mile Point:06.97	Closed due to road washout.Downed trees also with powerlines	After Thanksgiving		
Plantersville Drive S- 52	ВОТН	Jackson Villiage Mile Point:08.38	Exodus drive Mile Point:09.79	Closed due to flooding.	Undetermined		
Hampton County							
Road Name	Direction	From	То	Description	Anticipated Opening		
Pocataligo Rd S- 17	вотн	S-25-286 McPhersonville Church Rd Mile Point:11.27	S-25-601 Simmons Rd Mile Point:13.45	Closed due to dam failure. Pond overtopped and washed road.	Undetermined		

Pocotaligo Rd. S- 17		S-25-27 Lowndes Lake Rd. Mile Point:02.83	S-25-36 Possum Corner Rd. Mile Point:08.42	Closed due to road washout.	After Thanksgiving
Horry County	,				
Road Name	Direction	From	То	Description	Anticipated Opening
<u>DEPOT RD</u> <u>S- 14</u>	вотн	US-501BUS Mile Point:00.00	S26-345 (DOBROS RD) Mile Point:00.93	Closed due to flooding.	Undetermined
<u>HWY 19</u> <u>S- 19</u>	вотн	PLAYCARD ENVIRONMENTAL CENTER Mile Point:14.80	SC 410 Mile Point:15.04	Closed due to flooding.	Undetermined
<u>HWY 19</u> <u>S- 19</u>	ВОТН	S26-97(ADRIAN HWY) Mile Point:05.44	S26-67 (MCNABB SHCT RD) Mile	Closed due to flooding.	Undetermined
<u>HWY 45</u> <u>S- 45</u>	вотн	S-67 GURLEY RD. Mile Point:07.46	Point:08.49 DANNY RD COUNTY RD. Mile Point:08.95	Closed due to road washout.	Before Thanksgiving
<u>Highway 905</u> <u>SC 905</u>	ВОТН	L-2224 (Kingston Street) Mile Point:00.82	S-1120 (Glass Hill Drive) Mile Point:01.64	Closed due to flooding.	Undetermined
LEES LANDING CIRCLE S- 901	вотн	BURRISS ROAD (LOCAL RD) Mile Point:00.00	DEAD END Mile Point:02.02	Closed due to flooding.	Undetermined
LEES LANDING CIRCLE S- 1135	ВОТН	KENWORTH CIRCLE (LOCAL RD) Mile Point:00.19	S26-1183 (LEES LANDING RD) Mile Point:02.15	Closed due to flooding.	Undetermined
LEES LANDING CIRCLE S- 1183	вотн	S26-901(LEES LANDING CIRCLE) Mile Point:00.00	S26-1135 (LEES LANDING CIRCLE) Mile Point:00.90	Closed due to flooding.	Undetermined
OLD REEVES FERRY RD S- 105	ВОТН	SC-905 Mile Point:04.07	L376(GRAY OAKS DRIVE) Mile Point:05.21	Closed due to flooding.	Undetermined
PEACHTREE RD S- 611	ВОТН	END OF S-611 Mile Point:00.00	S-616 Mile Point:02.51	Closed due to flooding.	Undetermined
PEE DEE HWY S- 24	ВОТН	S26-63(ANTIOCH RD) Mile Point:14.30	S26-1049 (SHADY GROVE RD) Mile Point:15.19	Closed due to flooding and washout at culvert.	Before Thanksgiving
RED BLUFF RD S- 31	BOTH	S26-66(HWY 66) Mile Point:10.72	S26-754 (HOLLY HILL	Closed due to road washout.	After Thanksgiving

RED BLUFF RD S- 31 S. Highway 701	вотн	SC-90 Mile Point:00.00 S-67 (Highway 67)	RD) Mile Point:12.27 SC-905 Mile Point:03.84 S-19 (W.	Closed due to flooding. Closed due to road	Undetermined After
<u>US 701</u>		Mile Point:27.22	Highway 19) Mile	washout.	Thanksgiving
WACCAMAW DRIVE S- 639	ВОТН	US-501 Mile Point:00.00	Point:29.79 DEAD END Mile Point:00.90	Closed due to flooding.	Undetermined
<u>s - 23</u> <u>S- 23</u>	ВОТН	s-1136 Mile Point:15.81	s - 1115 Mile Point:16.19	Closed due to road washout.	After Thanksgiving
Marion Count	ty				
Road Name	Direction	From	То	Description	Anticipated Opening
Bay Road S- 86	вотн	L-595 (Archie's Old Place) Mile Point:07.06	US-378 (E. Highway 378) Mile Point:07.68	Damage to any portion of bridge (deck, rail, median barrier, column, beam, pier, etc.).	Before Thanksgiving
<u>Calder Road</u> <u>S- 396</u>	ВОТН	S-505 (Collins Road) Mile Point:00.38	S-502 (Sandhill Road) Mile Point:01.24	Closed due to road washout.	Before Thanksgiving
N. Highway 41 SC 41	ВОТН	S-21 (Millers Road) Mile Point:26.85	SC-917 (E. Highway 917) Mile Point:28.70	Partial or full collapse of bridge.	After Thanksgiving
N. Highway 501 US 501	BOTH	Dillon County Mile Point:00.00	SC-38 (Highway 38) Mile Point:00.72	Closed due to road washout in Dillon County. The closure extends into Marion County.	Before Thanksgiving
N. Park Street Extension S- 267	вотн	S-262 (Poston Street) Mile Point:00.16	S-266 (Lake Street) Mile Point:00.27	Closed due to washout at bridge.	Before Thanksgiving
Marlboro County					
Road Name	Direction	From	То	Description	Anticipated Opening
Allen Ridge Road S- 99	вотн	S 32 Mile Point:00.00	S 465 Mile Point:02.09	Closed due to road washout.	After Thanksgiving
Covington Mill Pond S- 356	ВОТН	US 15 Mile Point:00.00	S 349 Mile Point:01.78	Closed due to road washout.	After Thanksgiving
Hebron Dunbar S- 23	ВОТН	Dillon County Line Mile Point:00.00	McQueen Mile Point:01.68	Closed due to road washout.	After Thanksgiving
Williamsburg	County				

Road Name	Direction	From	То	Description	Anticipated Opening
I M Graham Road S- 159	вотн	Roper Woods Road Mile Point:11.71	Old Georgetown Road Mile Point:12,89	Closed due to road washout.	Before Thanksgiving
Santee Road S- 45	ВОТН	SC 41 Mile Point:00.00	Wee Tee Drive Mile Point:04.51	Closed due to road washout.	Before Thanksgiving
<u>Simms Reach</u> <u>Road (S-45-30)</u> <u>S- 30</u>	ВОТН	Hwy. 521 (US 521) Mile Point:00.00	Simms Reach (S-45-285) Mile Point:08.78	Closed due to flooding.	Undetermined





Contractor Debris Collection							
County Start Date Quantity to Date							
Georgetown	10/13/2016	24566	CY				
Marion	10/15/2016	18288	CY				
Dorchester	10/15/2016	8523	CY				
Williamsburg	10/17/2016	13246	CY				
Darlington	10/17/2016	10053	CY				
Sumter	10/17/2016	7098	CY				
Horry	10/17/2016	4714	CY				
Florence	10/18/2016	9573	CY				
Colleton	10/20/2016	2489	CY				
Orangeburg	10/22/2016	634	CY				
Jasper	10/22/2016	-	CY				
Clarendon	10/22/2016	-	CY				
Berkeley	10/22/2016	-	CY				
Hampton	10/22/2016	-	CY				
Lee	10/22/2016	-	CY				
Dillon	10/24/2016	-	CY				
Marlboro	10/25/2016	-	CY				
Statewide Debris Total: 99184 CY							