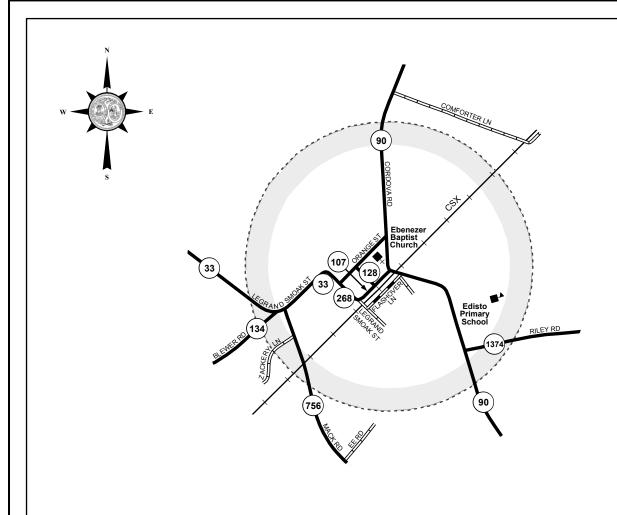
## **CORDOVA, ORANGEBURG CO**



## **General Highway System** TOWN OF CORDOVA ORANGEBURG COUNTY

PREPARED BY THE

SOUTH CAROLINA DEPARTMENT OF TRANSPORTATION

IN COOPERATION WITH THE

**U.S. DEPARTMENT OF TRANSPORTATION** FEDERAL HIGHWAY ADMINISTRATION

**AUGUST 2017** 

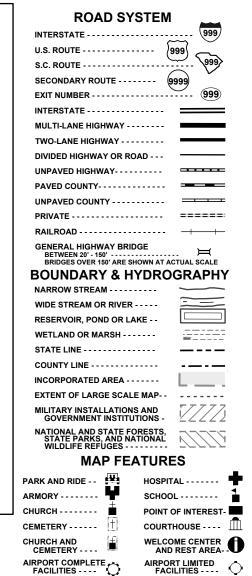
The South Carolina Department of Transportation makes no representations or warranties, implied or expressed, concerning the accuracy, completeness, reliability, or suitability, for any particular purpose of the information and data contained on this map or any information furnished in connection herewith.

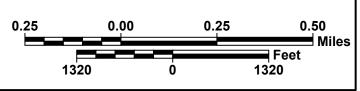
For ordering information, please contact:

**South Carolina Department of Transportation Engineering Publications Sales Office** 955 Park Street - Room 122 Columbia, SC 29201 (803) 737-4533

E-mail: engrpubsales@scdot.org

For comments concerning this map, please contact: GIS/Mapping - (803) 737-3103 GISMapping@scdot.org





SCDOT DISTRICT OFFICE /

MAINTENANCE SHOP -

FACILITIES - - - -