

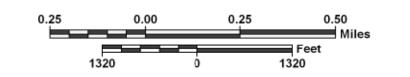
TRAFFIC FLOW MAP **TOWN OF KERSHAW** LANCASTER COUNTY

PREPARED BY THE

SOUTH CAROLINA DEPARTMENT OF TRANSPORTATION IN COOPERATION WITH THE

U.S. DEPARTMENT OF TRANSPORTATION FEDERAL HIGHWAY ADMINISTRATION

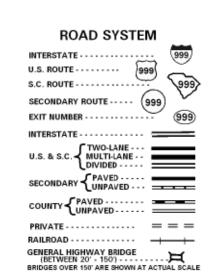
OCTOBER 2009



The South Carolina Department of Transportation makes no representations or warranties, implied or expressed, concerning the accuracy, completeness, reliability, or suitability, for any particular purpose of the information and data contained on this map or any information furnished in connection herewith.

For ordering information, please contact:
South Carolina Department of Transportation
Engineering Publications Sales Office
955 Park Street - Room G-19B
Columbia, SC 29201 (803) 737-4533
E-mail: engrpubsales@scdot.org

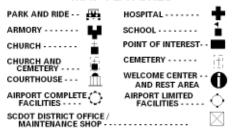
For comments concerning this map, please contact: GIS/Mapping - (803) 737-1677



BOUNDARY & HYDROGRAPHY

NARROW STREAM	
WIDE STREAM OR RIVER	
RESERVOIR, POND OR LAKE	
WETLAND OR MARSH · · · · · · ·	
STATE LINE	
COUNTY LINE	
INCORPORATED AREA	
EXTENT OF LARGE SCALE MAP	
MILITARY INSTALLATIONS AND GOVERNMENT INSTITUTIONS	7/////
NATIONAL AND STATE FORESTS, STATE PARKS, AND NATIONAL WILDLIFE REFUGES	77777.

MAP FEATURES



TRAFFIC

KERSHAW, LANCASTER CO