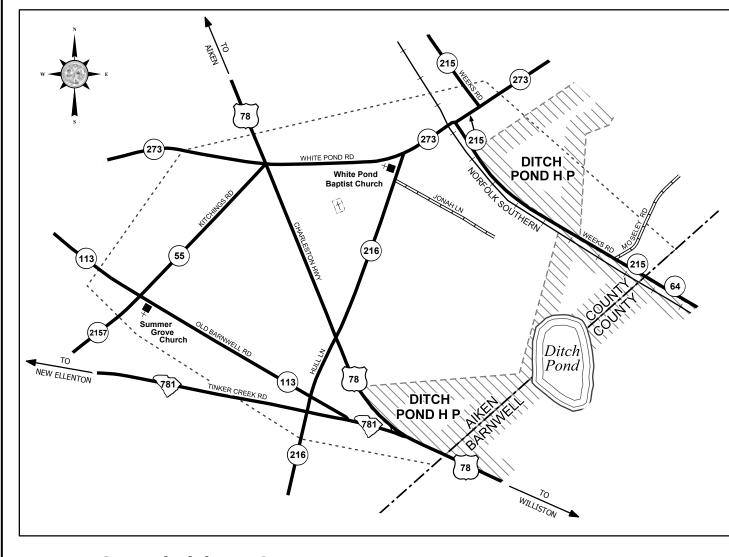
AREA OF WHITE POND, AIKEN COUNTY



General Highway System AREA OF WHITE POND AIKEN COUNTY

PREPARED BY THE

SOUTH CAROLINA DEPARTMENT OF TRANSPORTATION IN COOPERATION WITH THE U.S. DEPARTMENT OF TRANSPORTATION

FEDERAL HIGHWAY ADMINISTRATION

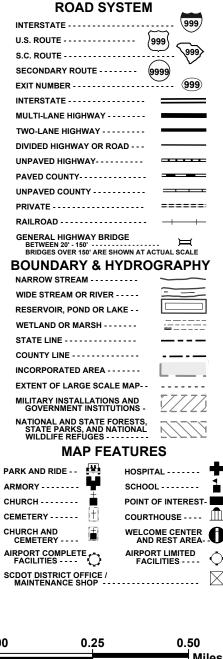


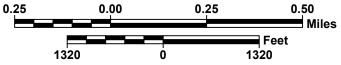
OCTOBER 2017

The South Carolina Department of Transportation makes no representations or warranties, implied or expressed, concerning the accuracy, completeness, reliability, or suitability, for any particular purpose of the information and data contained on this map or any information furnished in connection herewith.

For ordering information, please contact: South Carolina Department of Transportation Engineering Publications Sales Office 955 Park Street - Room 122 Columbia, SC 29201 (803) 737-4533 E-mail: engrpubsales@scdot.org

For comments concerning this map, please contact: GIS/Mapping - (803) 737-3103 E-mail: gismapping@scdot.org





www.scdot.org